

17/03330/FUL

New College & New College School,
Savile Road;

General Site Photos & Visualisations Drawings

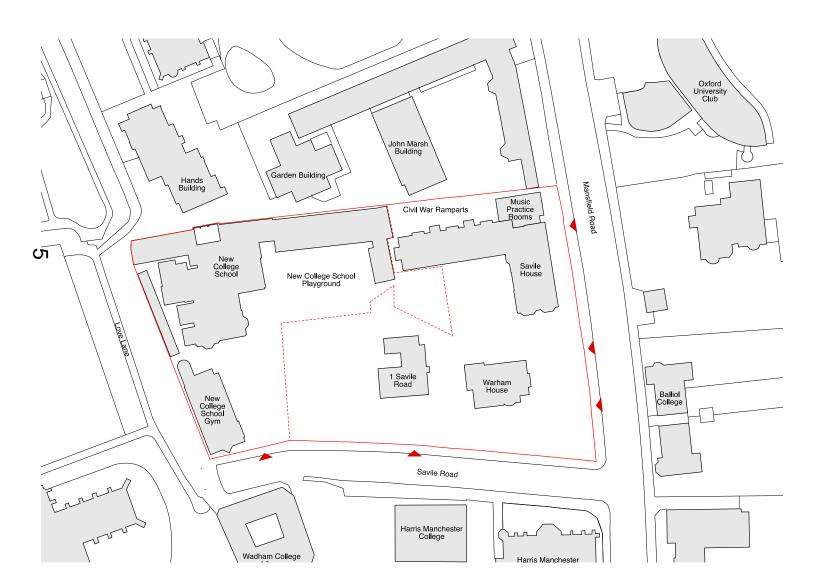
- Site Layout
- Site Elevations
- Main Quad Building



Location Plan

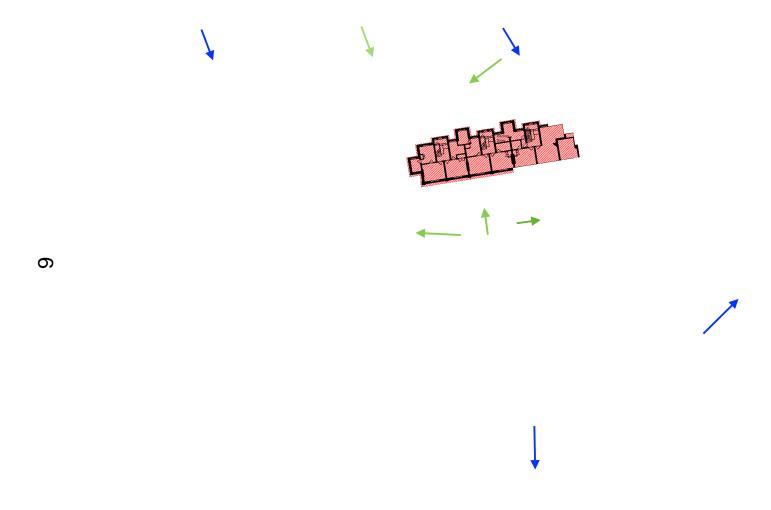


Existing Block Plan






Existing Site Plan, Ground Floor Plan





Existing Site Aerial view

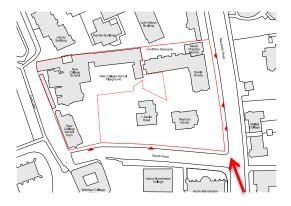


View from Mansfield Road

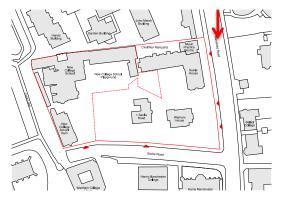




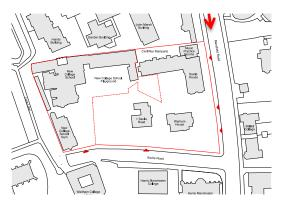






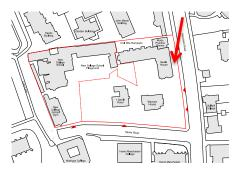






Mansfield Road, Savile House



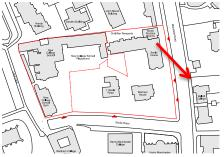


Mansfield Road; Savile House and Warham House



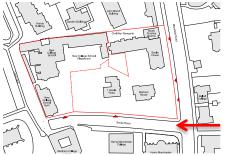






Harris Manchester College, View down Savile Road





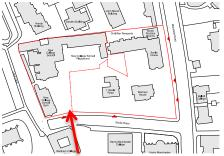
View from Savile Road onto New College School main entrance





New College School main entrance





Existing New College School gym





New College School Extension 1959-60





New College School 1903





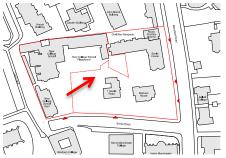
New College School, View towards Savile Road





View onto Savile House Extension and No. 1 Savile House





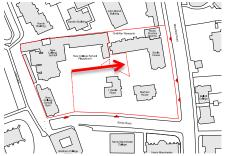
No.1 Savile Road 1902





Savile House 1897





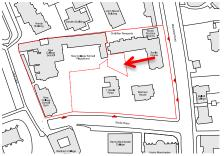
Savile House Extension 1935





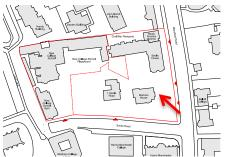
Pre Prep Playground





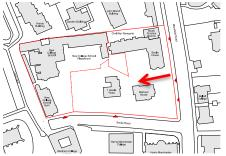
Warham House 1922






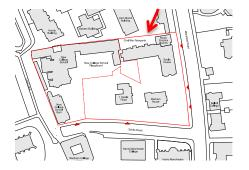
Warham House 1922





Civil War Ramparts, View from Mansfield College






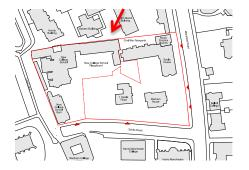
Civil War Ditch, View from Mansfield College





Civil War Ditch, View from Mansfield College





View from Mansfield College onto New College School Extension



